These documents have been scanned!

Do not place un-scanned documents beneath this notice!

Do not remove this notice from this file!

GPO Jacket No. 560-102
Print Order 61540
Rise Business Services, LLC
Job=AZ15 5/21/2019



Box Number= AZ15074

1 | 100 | 100 | 100 | 100 | 100 | 100 | 100 | 100 | 100 | 100 | 100 | 100 | 100 | 100 | 100 | 100 | 100 | 100 |

Claim Begin-End: AMC452853-AMC452853

1 Initial Receipt



United States Department of the Interior Bureau of Land Management

Receipt

DIV OF LANDS, MINRLS & ENERGY ONE N CENTRAL AVE PHOENIX, AZ 85004 -4427 Phone: 602-417-9200

No:

4361071

Transaction #: 4478282

Date of Transaction: 01/31/2019

CUSTOMER:

RICHARD GWYNNE 4750 N GOLD DR

APACHE JUNCTION, AZ 85220-9102 US

EREN	
ENTE	
= FEB 07 2019	
The Control of the Co	
01	

LINE #	QTY	DESCRIPTION	REMARKS	UNIT PRICE	TOTAL
1	1.00	LOCATABLE MINERALS / MINING CLAIMS- NEW,UNADJUD, ONE OR MORE AUTH NOS / NEW MINING CLAIM PROCESSING FEE CASES: AMC452853/\$20.00		- n/a -	20.00
2	1.00	LOCATABLE MINERALS / MINING CLAIMS- NEW,UNADJUD, ONE OR MORE AUTH NOS / NEW MINING CLAIMS LOCATION FEE CASES: AMC452853/\$37.00		- n/a -	37.00
3	1.00	LOCATABLE MINERALS / MINING CLAIMS- NEW,UNADJUD, ONE OR MORE AUTH NOS / NEW MINING CLAIMS MAINTENANCE FEE CASES: AMC452853/\$155.00		- n/a -	155.00
			TOTA	I.:	\$212.00

PAYMENT INFORMATION										
1	AMOUNT:	212.00	POSTMARKED:	N/A						
	TYPE:	CASH	RECEIVED:	01/31/2019						
		GWYNNE, RICHARD 4750 N GOLD DR APACHE JUNCTION AZ 85220-9102 US								

REMARKS	

This receipt was generated by the automated BLM Collections and Billing System and is a paper representation of a portion of the official electronic record contained therein.

These documents have been scanned!

Do not place un-scanned documents beneath this notice!

Do not remove this notice from this file!

GPO Jacket No. 560-102 Print Order 61540 Rise Business Services, LLC Job=AZ15 5/21/2019



Box Number= AZ15074



Claim Begin-End: AMC452853-AMC452853

2 Correspondence



NO DOCUMENTS FOUND

NO DOCUMENTS FOUND NO DOCUMENTS FOUND

These documents have been scanned!

Do not place un-scanned documents beneath this notice!

Do not remove this notice from this file!

GPO Jacket No. 560-102 Print Order 61540 Rise Business Services, LLC Job=AZ15 5/21/2019



Box Number= AZ15074



Claim Begin-End: AMC452853-AMC452853

3 Transfers



NO DOCUMENTS FOUND

NO DOCUMENTS FOUND NO DOCUMENTS FOUND

These documents have been scanned!

Do not place un-scanned documents beneath this notice!

Do not remove this notice from this file!

GPO Jacket No. 560-102
Print Order 61540
Rise Business Services, LLC
Job=AZ15 5/21/2019



Box Number= AZ15074



Claim Begin-End: AMC452853-AMC452853

4 Annual Filings



Will-Sign-mail

(Owner's Mailing Address)

(Owner's Name - Please Print)

(Owner's Mailing Address)

NW-

(Continued on page 2)

Form 3830-2 (January 2017)

UNITED STATES DEPARTMENT OF THE INTERIOR BUREAU OF LAND MANAGEMENT

MAINTENANCE FEE WAIVER CERTIFICATION

OMB NO. 1004-0114 Expires: January 31, 2020

SEE INSTRUCTIONS ON PAGE 2

 This small miner waiver is filed for the assessment year beginning on September 1, 2 The undersigned and all related parties owned ten or fewer mining claims, mill, or tur 	019 and ending on September 1, 2020 nel sites located and maintained on Federal lands in the United States
of America on September 1, 2019.	
 The undersigned have performed the assessment work required by law for each mining the undersigned must file an affidavit of assessment work with the Bureau of Land Ma 	
4. The undersigned understand that if the assessment work obligation has not yet come d	ue under 30 U.S.C. 28 (for those claims in their first assessment year only),
a notice of intent to hold reciting this condition must be recorded by the December 30t	
The undersigned understand that mill and tunnel sites may also be listed on this waive intent to hold for these sites is required to be filed with the BLM by the December 30th	어떤 이렇게 되었다. 얼마나 아니는 아이를 하는 것이 되었다면 하는데 아이들이 아이들이 아이들이 아이들이 아이들이 아이들이 아니는데 아이들이 아니는데 아이들이 아니는데 아이들이 아니는데 아이들이 아니는데 아니는데 아이들이 아니는데 아이들이 아니는데 아이들이 아니는데 아니는데 아니는데 아니는데 아니는데 아니는데 아니는데 아니는데
6. The undersigned understand and acknowledge that pursuant to 43 U.S.C. 1212 and 18	U.S.C. 1001, the filing or recording of a false, fictitious, or fraudulent
document with the BLM may result in a fine of up to \$250,000, a prison term not to ex 7. The mining claims, mill or tunnel sites for which this waiver from payment of the main	
CLAIM OR SITE NAME	BLM RECORDATION SERIAL NUMBER
	AMC 452853
Will Gagnine	AILC 132833
2.	
3.	
4.	7 2 20
5.	3 3 x
6.	9 AUG AR
7.	X. 2 500
8.	ARIZON
9.	Z O O
10.	22 22
The owner(s) (claimants) of the above mining claims and sites are:	grihere
5	8
(Owner's Name - Please Print)	JUST.
(Owner's Name - Please Print)	(Owner's Signature)
4750 N. Gold Dr P	Inache JCH. Az 85127
(Owner's Mailing Address)	(City) (State) (Zip Code)
Ac 483	
(Owner's Name - Please Print) ENTERED SEP	0 9 2019 (Owner's Signature)
Po	
(Owner's Mailing Address) Second and Signature is on 1 (Owner's Name - Please Print) Received on 8/2	(City) (State) (Zip Code)
Signature is on V	Vaiver#2
(Owner's Name - Please Print) Received on 8/2	Owner's Signature)

(City) (State) (Zip Code)

(Owner's Signature)

(State)

(City)

(Zip Code)

(Owner's Name - Please Print)	(Owr	ner's Signature)	
(Owner's Ivanic - Flease Film)	(Owi	ici s Signature)	
(Owner's Mailing Address)	(City)	(State)	(Zip Code
(Owner's Name - Please Print)	(Owr	ner's Signature)	
(Owner's Mailing Address)	(City)	(State)	(Zip Code
(Owner's Name - Please Print)	(Owr	ner's Signature)	
(Owner's Mailing Address)	(City)	(State)	(Zip Code
(Owner's Name - Please Print)	(Own	ner's Signature)	
(Owner's Mailing Address)	(City)	(State)	(Zip Code

INSTRUCTIONS

- 1. This certification is made under the provisions of 43 U.S.C. § 1744 and 30 U.S.C. §28-28k and the regulations thereunder (43 CFR Part 3830).
- 2. The claimant(s) must fill in the dates in paragraph 1 for the beginning and ending of the assessment year for which this waiver is sought.
- 3. The claimant(s) must fill in the date in paragraph 2 for the beginning of the assessment year for which this waiver is sought.
- 4. All claim and site names and BLM serial numbers must be listed for the mining claims, mill sites, and tunnel sites for which the waiver is sought.
- 5. All owners of the mining claims, mill sites, and tunnel sites and their addresses must be given.

false, fictitious or fraudulent statements or representations as to any matter within its jurisdiction.

- 6. This waiver form must be signed by all the claimants or their designated agent, in original form. If an agent is designated, a notarized designation of agent, signed by all of the claimants with proper address given, must be submitted with this waiver.
- 7. This form must be filed no later than September 1st for the upcoming assessment year in the BLM State Office where the mining claims or sites are recorded, or the waiver cannot be granted by the BLM. (Example: To obtain a waiver for the assessment year 2012, which begins on September 1, 2011, you must qualify for and file for a waiver no later than September 1, 2011, in the proper BLM State Office.)
- 8. For all mining claims which require assessment work, you must record an affidavit of labor on or before the December 30th immediately following the filing of this waiver. For all other mining claims or sites waived, you must record a notice of intent to hold on or before the December 30th immediately following the filing of this waiver.
- 9. Mill and tunnel sites may also be listed on this waiver and be waived from payment of the maintenance fee. A notice of intent to hold for these sites is required to be filed by the December 30th following the filing of this waiver.


FOR OFFICIAL USE ONLY

Paperwork et Bln Lighten Cair Richard Gwyner iched Grynna A A ROST 32 POR WYR GUYNNE

UNITED STATES DEPARTMENT OF THE INTERIOR

Bureau of Land Management Arizona State Office 1 North Central Avenue, Suite 800 Phoenix, Arizona 85004-4427

OFFICIAL BUSINESS
PENALTY FOR PRIVATE USE, \$300



PHOENIX AZ 852

AN EQUAL OPPORTUNITY EMPLOYER 2019 PM 3 L



BLM One N CENTRAL AVE SLITE 800 PHOENIX AZ 85004

85004-442700

Form 3830-2 • (January 2017)

UNITED STATES DEPARTMENT OF THE INTERIOR BUREAU OF LAND MANAGEMENT

MAINTENANCE FEE WAIVER CERTIFICATION

FORM APPROVED OMB NO. 1004-0114 Expires: January 31, 2020

BLM RECORDATION SERIAL NUMBER

SEE INSTRUCTIONS ON PAGE 2

This small miner waiver is filed for the assessment year beginning on September 1, 201 and ending on September 1, 2020

The undersigned and all related parties owned ten or fewer mining claims, mill, or tunnel sites located and maintained on Federal lands in the United States of America on September 1, 2019

The undersigned have performed the assessment work required by law for each mining claim listed prior to filing this waiver and understand that by filing this form, the undersigned must file an affidavit of assessment work with the Bureau of Land Management (BLM) by the December 30th following the filing of this waiver.

4. The undersigned understand that if the assessment work obligation has not yet come due under 30 U.S.C. 28 (for those claims in their first assessment year only), a notice of intent to hold reciting this condition must be recorded by the December 30th following the filing of this waiver.

The undersigned understand that mill and tunnel sites may also be listed on this waiver and be waived from payment of the maintenance fee, and that a notice of intent to hold for these sites is required to be filed with the BLM by the December 30th following the filing of this waiver.

The undersigned understand and acknowledge that pursuant to 43 U.S.C. 1212 and 18 U.S.C. 1001, the filing or recording of a false, fictitious, or fraudulent document with the BLM may result in a fine of up to \$250,000, a prison term not to exceed five years, or both.

The mining claims, mill or tunnel sites for which this waiver from payment of the maintenance fees is requested are:

CLAIM OR SITE NAME

SAll: AHM	AMC	452853	
	1		
- Andrew Control of the Control of t			
e owner(s) (claimants) of the above mining claims and sites are:			
Richard Guynne (Owner's Name - Please Print)	Richard &	Jwyme	
(Owner's Name - Please Print)	A 1 + (O)	wner's Signature)	
4750 N. Gold Dr		AZ	8512
(Owner's Mailing Address)	(City)	(State)	(Zip Code)
(Owner's Name - Please Print)	(Ov.	wner's Signature)	
(Owner's Mailing Address)	(City)	(State)	(Zip Code)
(Owner's Name - Please Print)	AC483	ypar's Signatura)	
(Owner's Name - Please Finit)	ENTER	vner's Signature) ED SEP 0 9 2019	
(Owner's Mailing Address) VNOZIBV XII	(City)	(State)	(Zip Code)
NG 22 A 10-33	6107		
(Owner's Name - Please Print) Owner's Mailing Address Owner's Mailing Address	(0	vner's Signature)	



	(Owner's Name - Please Print)	(Owner's Signature)					
	(Owner's Mailing Address)	(City)	(State)	(Zip Code)			
	(Owner's Name - Please Print)	. (Ом	ner's Signature)				
	(Owner's Mailing Address)	(City)	(State)	(Zip Code)			
	(Owner's Name - Please Print)	wO)	ner's Signature) .				
	(Owner's Mailing Address)	(City)	(State)	(Zip Code)			
	(Owner's Name - Please Print)	(Own	ner's Signature)				
7	(Owner's Mailing Address)	(City)	(State)	(Zip Code)			

18 U.S.C. 1001 and 43 U.S.C. 1212 make it a crime for any person knowingly and willfully to make to any department or agency of the United States any false, fictitious or fraudulent statements or representations as to any matter within its jurisdiction.

INSTRUCTIONS

- 1. This certification is made under the provisions of 43 U.S.C. § 1744 and 30 U.S.C. §28-28k and the regulations thereunder (43 CFR Part 3830).
- 2. The claimant(s) must fill in the dates in paragraph 1 for the beginning and ending of the assessment year for which this waiver is sought.
- 3. The claimant(s) must fill in the date in paragraph 2 for the beginning of the assessment year for which this waiver is sought.
- 4. All claim and site names and BLM serial numbers must be listed for the mining claims, mill sites, and tunnel sites for which the waiver is sought.
- 5. All owners of the mining claims, mill sites, and tunnel sites and their addresses must be given.
- 6. This waiver form must be signed by all the claimants or their designated agent, in original form. If an agent is designated, a notarized designation of agent, signed by all of the claimants with proper address given, must be submitted with this waiver.
- 7. This form must be filed no later than September 1st for the upcoming assessment year in the BLM State Office where the mining claims or sites are recorded, or the waiver cannot be granted by the BLM. (Example: To obtain a waiver for the assessment year 2012, which begins on September 1, 2011, you must qualify for and file for a waiver no later than September 1, 2011, in the proper BLM State Office.)
- 8. For all mining claims which require assessment work, you must record an affidavit of labor on or before the December 30th immediately following the filing of this waiver. For all other mining claims or sites waived, you must record a notice of intent to hold on or before the December 30th immediately following the filing of this waiver.
- 9. Mill and tunnel sites may also be listed on this waiver and be waived from payment of the maintenance fee. A notice of intent to hold for these sites is required to be filed by the December 30th following the filing of this waiver.



(Continued on page 3)

These documents have been scanned!

Do not place un-scanned documents beneath this notice!

Do not remove this notice from this file!

GPO Jacket No. 560-102 Print Order 61540 Rise Business Services, LLC Job=AZ15 5/21/2019



Box Number= AZ15074



Claim Begin-End: AMC452853-AMC452853

5 Miscellaneous



NO DOCUMENTS FOUND

NO DOCUMENTS FOUND NO DOCUMENTS FOUND

These documents have been scanned!

Do not place un-scanned documents beneath this notice!

Do not remove this notice from this file!

GPO Jacket No. 560-102 Print Order 61540 Rise Business Services, LLC Job=AZ15 5/21/2019



Box Number= AZ15074



Claim Begin-End: AMC452853-AMC452853

6 Location Notices-Amendments and Supporting Documents



Data Entered: MTP Checked By: GEO Checked By: **LEAD SERIAL NUMBER: AMC NUMBER OF CLAIMS & TYPE: CHARGES:** LODE Processing Fee @ \$20 = \$ PLACER Location Fee @ \$37 = \$ ASSOCIATION PLACER Maintenance Fee @ \$155 = \$ MILL SITE Add'l Maint Fee for Assoc Placer = \$ TUNNEL SITE SUBTOTAL \$ TOTAL ACREAGE: Per Claim Other Fees \$ (Placer Only) ____Other Fees \$ NUMBER OF LOCATORS: TOTAL \$ DOCUMENTS RECEIVED VIA: Over-the-Counter Mail [] TIMELY FILED: Yes [X] SEC / LEGAL DESCRIPTION: SEC SEC SEC _____ __ R _____ SEC ____ BLM [] FOREST SERVICE [] ______ SUBJ TO PL 359: Yes [] No [] WILDERNESS AREA [] SPLIT ESTATE: N/A[] SX[] PX[] OTHER[] SRHA [] Was proper Notice filed if located on SHRA Land? Yes [] No [] RECONVEYED MINERALS ON BLM LAND REQUIRE OPENING ORDER FROM 1944 TO 1993: Open to Entry On ______ N/A [] COMMENTS/STATUS: VOID [] PARTIALLY VOID [] PVT MINERALS [] WITHDRAWN LANDS [] OTHER[] [] Claimant acknowledges that portions of the following claim(s) site(s) may be void or voidable. **Printed Name of Claimant** Signature of Claimant

DATE

NING CLAIM STATUS REPORT

Business Interrupence Search All

Home Catalog



Advanced Help

Signed In As Cole, Shirley

Sign Out

LR2K Home

CR-24



Open

位 @



LR2000 Internal

Favorites

CR Geographic Report with Land

Download User Guide (pdf)

Purpose: This report produces a geographic listing of case information based on retrieval by Meridian/Township/Range. This report format will display the case type, case disposition, meridian, township, range, section, survey type, survey number, surface management agency, pending actions, serial number, and total case acres.

To refresh the query, do a **Ctrl-R**. It resets the page and clears any criteria fields that may have entries.



No Results

The specified criteria didn't result in any data. This is often caused by applying filters and/or selection steps that are too restrictive or that contain incorrect values. Please check your analysis filters and selection steps, and try again. The filters or selection steps currently being applied are shown below.

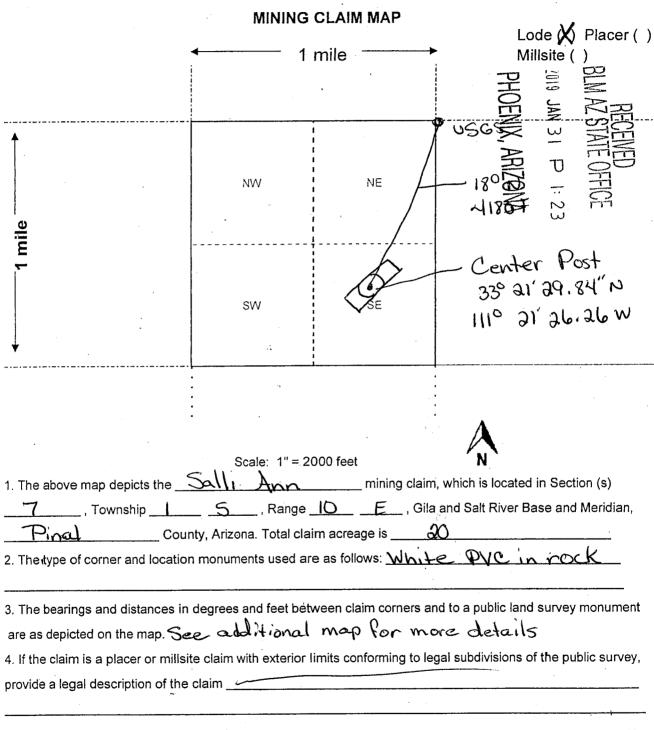
Filters

Disposition is equal to AUTHORIZED, CANCELLED, EXPIRED, PENDING, REJECTED, RELINQUISHED, WITHDRAWN and Meridian Township Range Section is equal to 14 0010S 0100E 007 SE and Admin State is equal to AZ

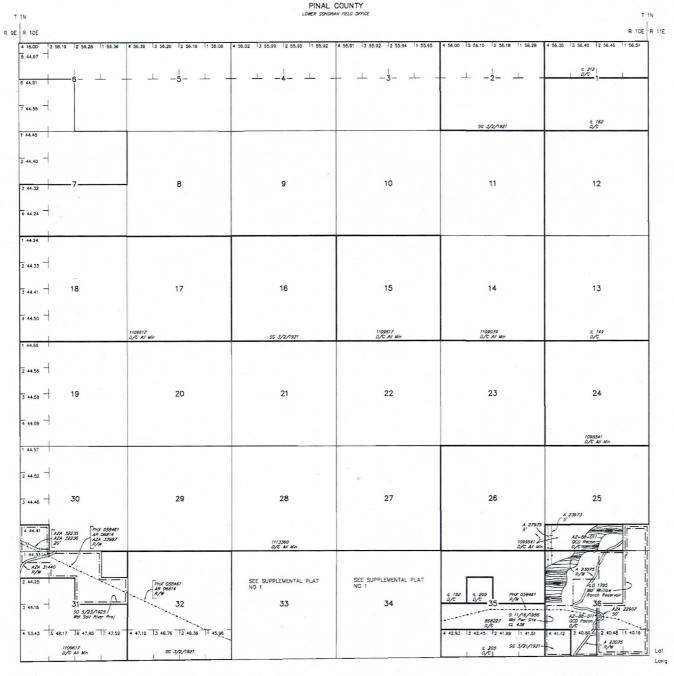
Return - Refresh

LOCATION NOTICE FOR LODE MINING CLAIM	1 6 1
☐ Amendment BLM Serial #	JAN AZ REC
NOTICE IS HEREBY GIVEN that the Salli Ann	BLM Date W A
lode mining claim has been located	Stamp E T 9
by Richard And Will GuyNNE whose current mailing	PECEIVED AZ STATE OFFICE JAN 3 I P 1: 2 JENIX, ARIZONA
address is 4750 N. Gold Dr.	
Apache Junction Lz. 85120	
The general course of this claim is NE - 5w	and it is situated in Pinal
County, Arizona. This claim is 1500 feet in length and 6	feet in width.
Total Claim Acreage. This claim runs from the location mon	ument on which this location notice
is posted on the centerline of the claim approximately <u>150</u> feet in	n a <u>NE</u> direction to the <u>NE</u>
end line and 750 feet in a SW direction to the Sw	end line. This claim is marked by six
monuments, one at each corner and one at the center of each end line	
The location monument on which this notice is posted is situated within	Section, Township _(Sour h
, Range 10 E, Gila Salt River Base and Meridian, Ariz	cona and this claim encompasses portions
of the following quarter section(s), section(s), Township(s) and Range(s	5 E Quarter
Section 7 township 1-5 Ran	ge 10 - E
Gila Salt River Base and Meridian, Arizona.	
The locality of this claim with reference to some natural object or perma	nent monument and additional information
(if any) concerning its locality are as follows: From The C	enter Post of the Clair
To the USGS Monument NE Co	
15 Aprox. 13° N And Aprox 4180 TApa The above in	
DATED AND POSTED on the ground this 30 day of January	
□ LOCATOR(s) □ AGENT	A Company of the Comp
Print Name(s) Richard Carynne, W. W. G.	wynn@
Signature(s) Prehad Leverma	
	Form MCF100 Revised July 2014

This form is available from the Arizona Geological Survey and may be reproduced.



TOWNSHIP 1 SOUTH RANGE 10 EAST OF THE GILA AND SALT RIVER MERIDIAN, ARIZONA



STATUS OF PUBLIC DOMAIN LAND AND MINERAL TITLES

RESURVEY		ORIGINAL SURVEY								
TRACT NO	T	R	SEC	SUBDIVISION						
-		-	-							
-										
	-	-	+							
		_	+							

FOR ORDERS AFFECTING DISPOSAL OR USE OF

UNIDENTIFIED LANDS WITHDRAIM FOR CLASSIFICATION,
MINERALS, WATER AND/OR OTHER PUBLIC PURPOSES,
REFER TO INDEX OF MISCELLANEOUS DOCUMENTS.

33"17"27"N 111"16"08"W

CURRENT TO LT GSR Mer

5-2-2017 ACAD T _ 1 S

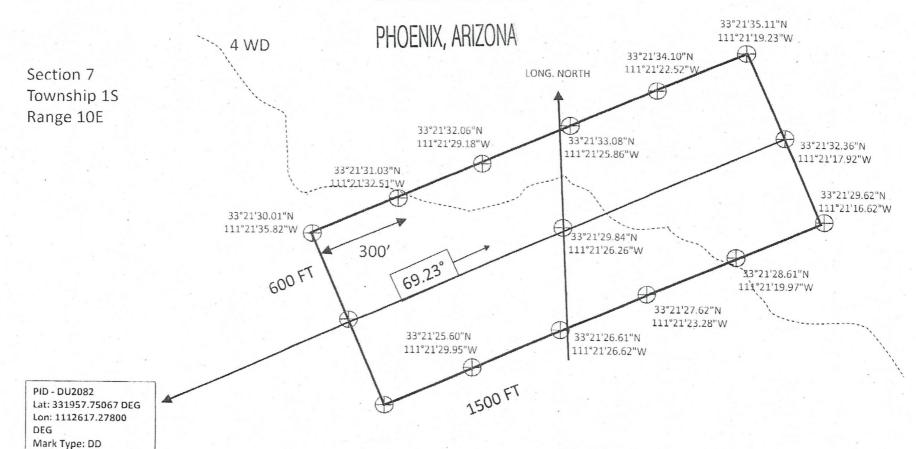
R _ 10 E

SCALE in chains
10 5 0 10 20 30

MARKINO STATEMENT
This plot is the Bureou's Record of Tiles, and should be used only as a graphic display of the township survey data. Record sharpon do not reflect title changes which may have been effected by lateral movements of rivers or other bodies of water Refer to the codastral surveys for official survey information.

RECEIVED BLM AZ STATE OFFICE

2019 JAN 31 P 1: 23



TOWNSHIP 1 SOUTH RANGE 10 EAST OF THE GILA AND SALT RIVER MERIDIAN, ARIZONA

PINAL COUNTY

STATUS OF PUBLIC DOMAIN LAND AND MINERAL TITLES

MTP SUPPL SECS 33,34

INDEX TO SEGREGATED TRACTS											
RESURVEY		ORIGINAL SURVEY									
TRACT NO	T	R	SEC	SUBDIVISION							
		_									
	_		1								



This plot is the Bureou's Record of Title, and should be used only as a graphic display of the township survey data. Recdender the conference of the state of the conference of the conference of the conference of the bodies of the effect of the conservation of the conference of th

1 43.30

A 9157 A 10826 R/W

SCALE in chains
5 0 5 10 2

CURRENT TO LT GSR Mer

4-19-2017 ACAD T 1 S
R 10 E

Last revised: 5/16/2017 TOWNSHIP 01 SOUTH RANGE 10 FAST OF THE GILA & SALT RIVER MERIDIAN, ARIZONA

_											ı	U	/V IV	1OI	אל וט אור	JUIN KANGE I	LASI U	FINE GILA & SALT			RIZUNA
										,	SUE	BDIV	/ISIC	N			Acres	Kind of Entry or Purpose	Serial Number or Order Number		Remarks
SEC	3	NE 1	/4		NW 1.	/4		SV	V 1/4		Τ		E 1/4		Lots	Other Description					
	NE	NW S	W SE	NE	NW S	W SI	. NE	NV	SW	/ SE	N	E N	W SV	V SI	E For orders affect	ing disposal or use of unidentified	lands withdrawn for	classification, minerals, water, and/or other	public purposes, and Inc	tan treaties, ref	er to Index to Miscellaneous Documents
25						T						T		Х	3.						·
36	х		х								X	(X	(X	Х				SO WDL QUEEN CREEK RESERVOIR SITE		2/7/1896	SO ENLGMT 3/13/1896; MOD 7/8/1921; SO MOD 2/8/1923; OTHER TPS: 1S 11E, 2S 11E;
34								х	Х	X			X			2S 10E;	160.00	SO ENLGMT QUEEN CREEK RESERVOIR SITE		3/13/1896	SO MOD 7/8/1921; SO REV 9/23/1922;
																ALL SECS 2, 16, 32, 36;		STATE GRANT	ACT OF CONGRESS	6/20/1910	TITLE TO STATE TO FIX ON APPROVAL OF SURVEY; SUBJECT TO PRIOR RIGHTS;
J						\(\frac{1}{2}\)										M&B SUBDIV UNDEF;		R/W RESERVOIR DIVERSION DAM AND CANAL	PHX-039897	9/26/1919	2S 10E; REV 9/29/1926; .
34							1	X			1				2-4				i		
36	Х		х								х	(X	(1, 2			SO MOD QUEEN CREEK RESERVOIR SITE, SO 2/7/1896 AND SO 3/13/1896		7/8/1921	SO PART REV 9/23/1922; SO MOD 2/8/1923;
35				$\ \cdot \ $			X	х			X	(x					160.00	PATENT / HE	858227	4/11/1922	
34								Х							2-4	2S 10E;		SO REV QUEEN CREEK RESERVOIR SITE, SO 3/13/1896 AND SO 7/8/1921		9/23/1922	O REST 10/28/1922;
34								х							2-4			O REST QUEEN CREEK RESERVOIR SITE, SO 9/23/1922		10/28/1922	
25					-		1							x							
36	Х		х			1.					х	X			1, 2			SO MOD QUEEN CREEK RESERVOIR SITE, SO 2/7/1896 AND SO 7/8/1921		2/8/1923	REV PLO 1795, 2/19/1959;
35						7			Х	Х	ŀ		х	. X			160.00	HE	PHX-055782	9/17/1923	CANC 2/8/1929;
34						16.7	П		Ι		х	ĊΧ			1, 2		166.89	HE	PHX-055807	9/24/1923	CANC 2/8/1929;
31			x x			Х	Х				X	(x			2, 3		328.41	SRHE	PHX-056382	2/9/1925	CANC 3/19/1927;
30									х			T									
		х	x x	Х	х			Ι.		Γ	Ŀ			Γ							
33				П					х	Х	Τ		X	Tx		l					
34				П		1	X	X	Х	X	X	X	X	X							
35							X	X			Х	Х				1N 8E;		SO WDL SALT RIVER PROJECT		5/23/1925	O PART REV 5/25/1951; PART REV PLO 2897, 1/29/1963;
30		11							Π			Ţ	Т								
31																					
32													I	$oxed{\mathbb{L}}$							
33								1.													
34						77 s															